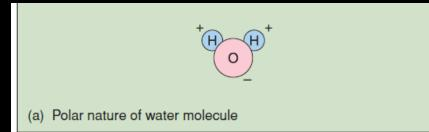
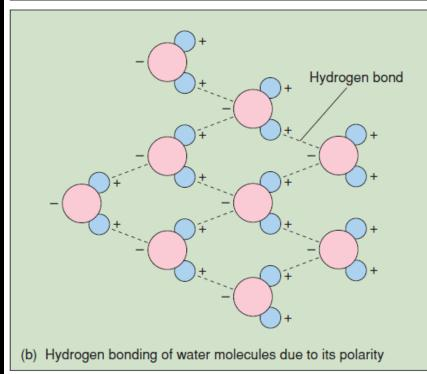


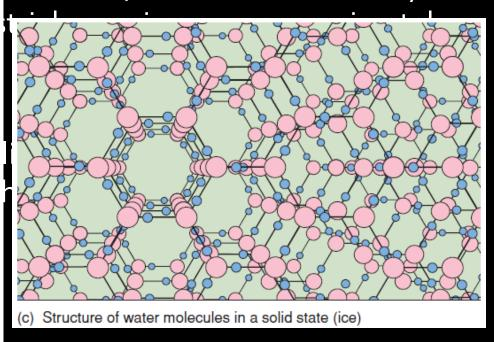
Nature of Water





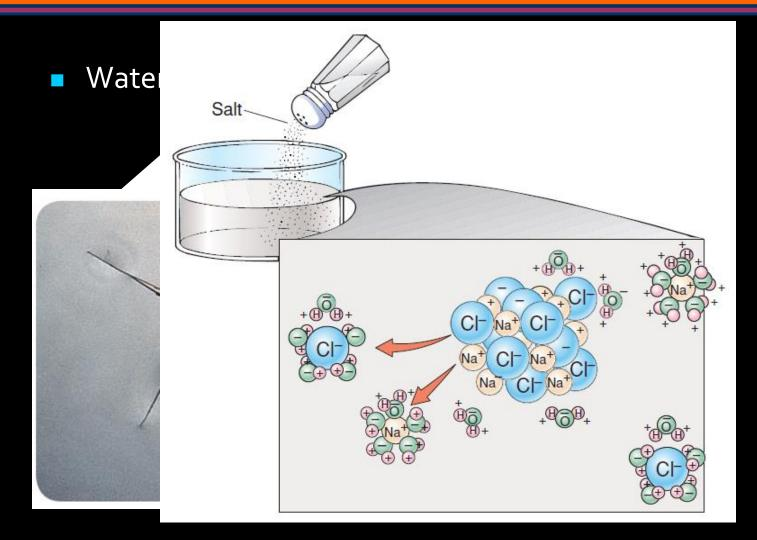


between 70% and 80% water by




Physical and Chemical Property





Ocean Water Summary

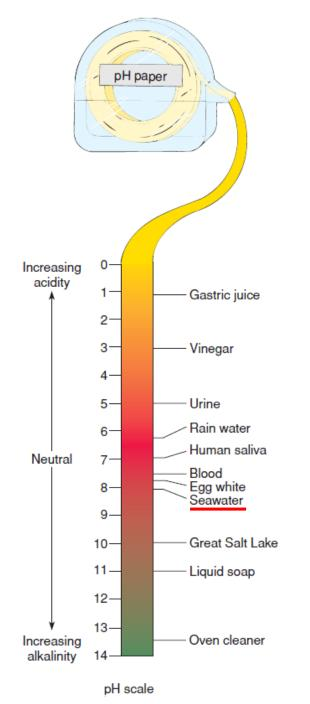




pH value

- Acids and Bases
- Acidic and Basic

HCO³⁻ and CO³⁻





 $(pH=-log [H^+])$

CO2 and Ocean pH



CO2 and Ocean pH



Salt water



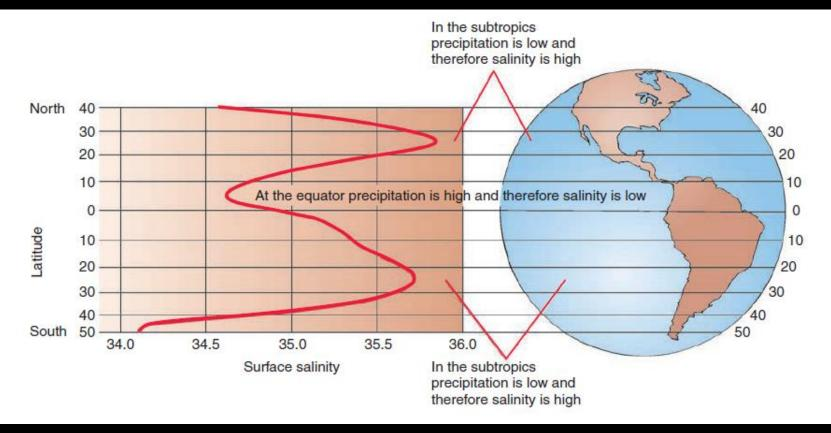
Composition of Seawater

Ion	g/kg Seawater	Percentage by Weight
Chloride (Cl ⁻)	19.35	55.07
Sodium (Na ⁺)	1076	30.62
Sulfate (SO ₄ ²⁻)	2.71	7.72
Magnesium (Mg ²⁺)	1.29	3.68
Calcium (Ca ²⁺)	0.41	1.17
Potassium (K+)	0.39	1.10
Bicarbonate (HCO ³⁻)	0.14	0.40

Salinity



3.5 % salt and 96.5 % water by mass



Gases in Seawater

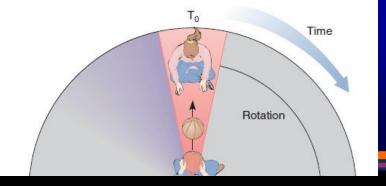


Gas	Percentage by Volume in Atmosphere	Percentage by Volume in Surface Seawater	Percentage by Volume in Ocean Total
Nitrogen (N ₂)	78.08	48	11
Oxygen (O ₂)	20.99	36	6
Carbon dioxide (CO ₂)	2.71	7.72	
Other Gases	1.29	3.68	

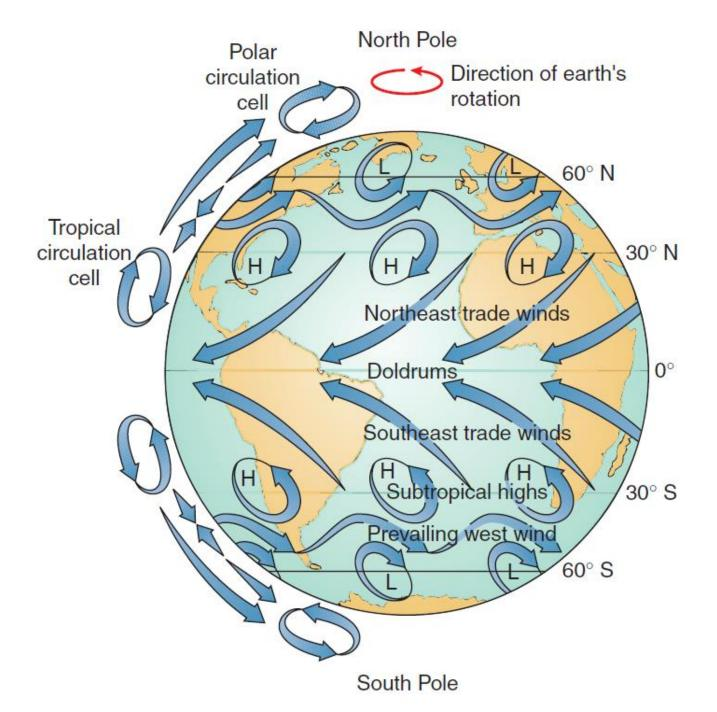
Wind and Currents



- Approximately 10% of ocean water is involved in surface currents. Driven by winds, the currents move water in the upper 400 meters (1,320 feet) of the ocean. These currents carry plankton in predictable paths through the surface waters, changing the distribution of planktonic food and dispersing planktonic larvae. Surface currents also influence the distribution of nekton, because predators follow the plankton and plankton feeders on which they prey.
- Coriolis Effect and Ekman spiral

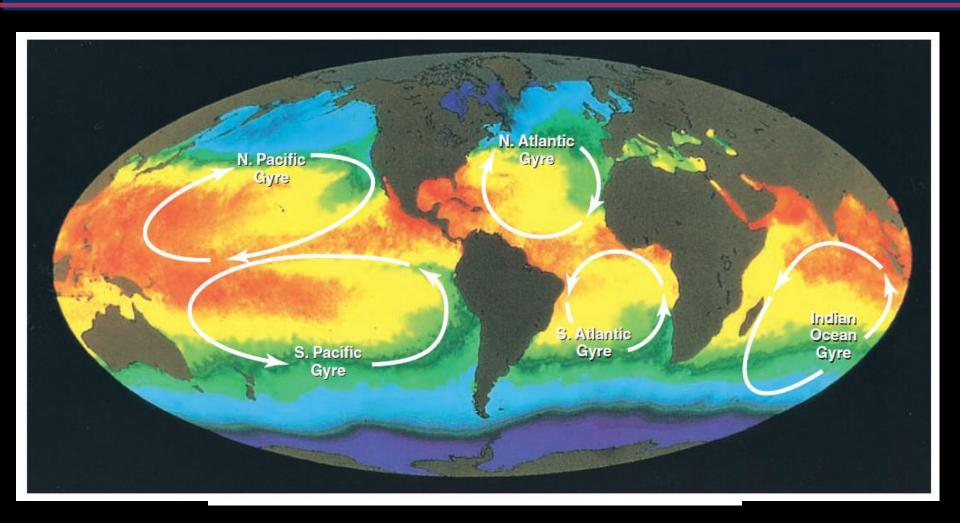




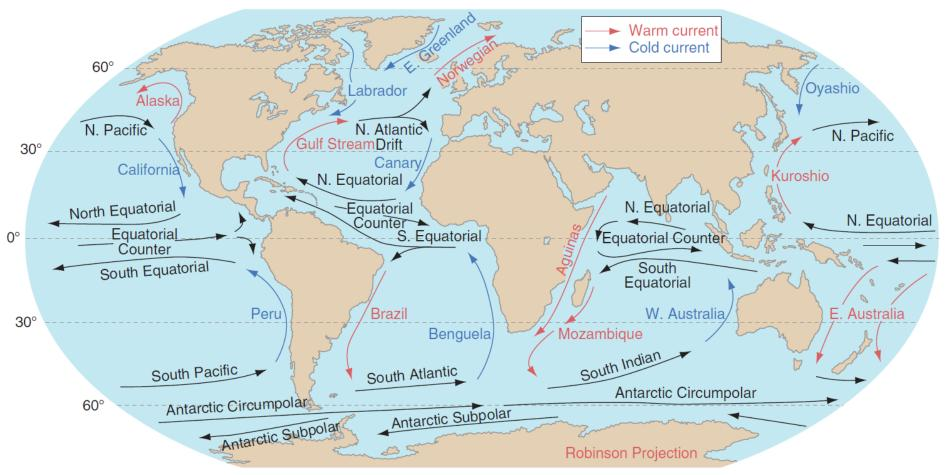


Current



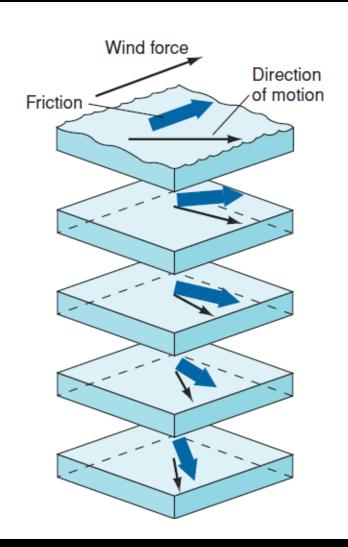


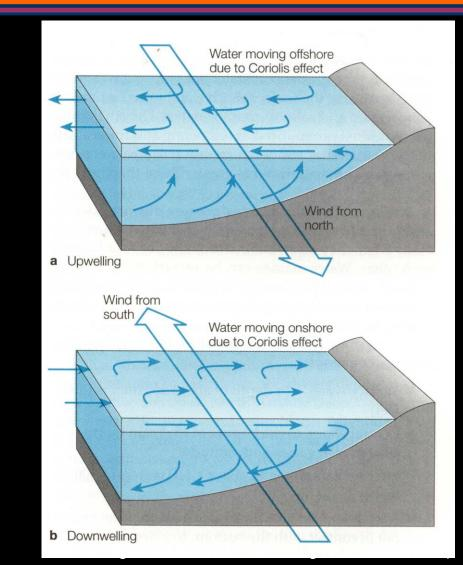




EKMAN SPIRAL







Upwelling and downwelling



- Upwelling is the process by which a combination of wind and ocean currents brings nutrient-laden water from the ocean bottom to the surface.
- Downwelling is the vertical movement of water in the downward direction.

In Summary

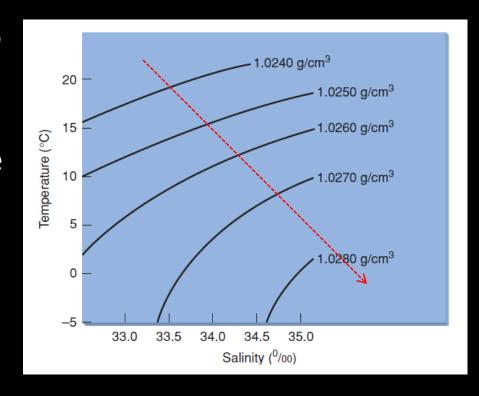


- Winds are produced by differences in the density of air. Warmer air at the equator rises and moves toward the poles, whereas colder air at the poles sinks and returns to the equator. Air masses in the Northern Hemisphere move to the right, and air masses in the Southern Hemisphere move to the left. This apparent deflection of air masses is called the *Coriolis effect*. Wind patterns are responsible for driving ocean currents. Like air masses, ocean currents are affected by the Coriolis effect, causing them to deflect. The combination of wind, gravity, and the Coriolis effect produces gyres, circular patterns of water flow at the ocean's surface.
- Water also flows from the surface to a depth of about 100 meters, a process known as *Ekman transport*.

Ocean layers and Ocean mixing



- Density of seawater is 1.0270 g/m³.
- In the open ocean, surface temperature is more decisive than salinity in determining the water's density.
- Salinity becomes a more important factor in determining the density of water close to shore.



Warm surface layer	20°C	Constant mixing by waves and currents
Thermocline	18°C ↓ 7°C	Temperature drops rapidly with depth
Cold deep layer, below the thermocline	3–5°C	Temperature relatively constant
(a)		

Surface layer	32.5 ⁰ /oo	Constant mixing by waves and currents
Halocline	32.7 ⁰ /00 ↓ 34.2 ⁰ /00	Salinity drops rapidly with depth
Deep water		High salinity

(b)

Surface layer	1.0245 g/cm ³	Density relatively constant
Pycnocline	1.0245 g/cm ³ ↓ 1.027 g/cm ³	Density changes rapidly with depth
Deep water		Density relatively constant

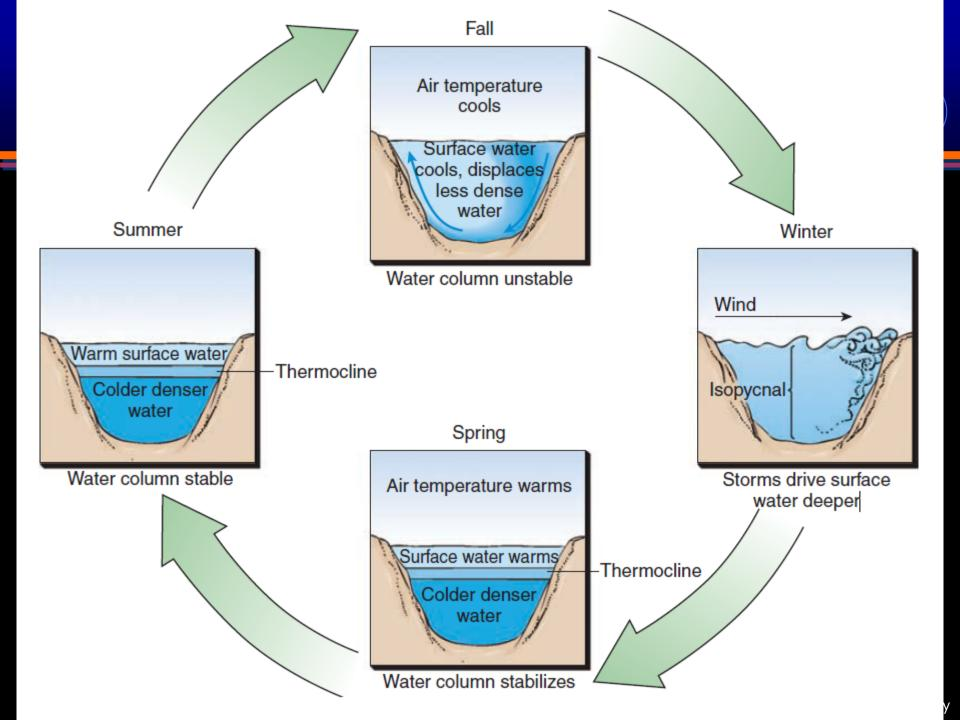


The *thermocline* is a zone in the ocean characterized by a rapid change in temperature with increasing depth.
(温跃层)

The *halocline* is a zone in the ocean that is characterized by a rapid change in salinity with depth.
(盐度跃层)

The *pycnocline* is a zone in the ocean that is characterized by a rapid change in density with depth.
(密度跃层)

GLOSSARY



El Niño Southern Oscillation

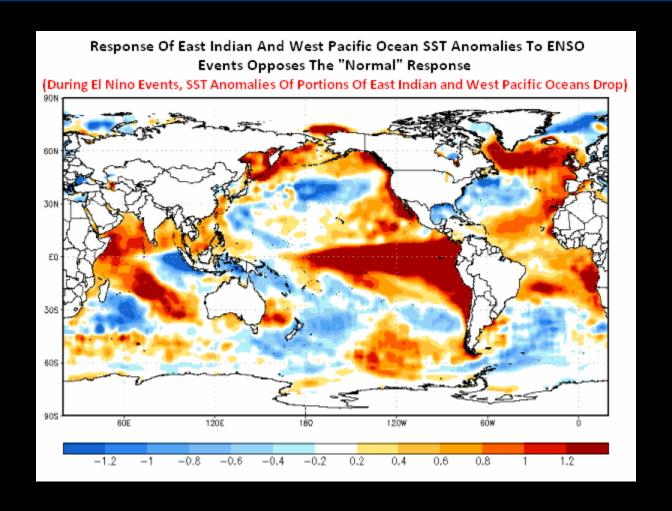


El Niño and La Niña



El Niño and La Niña





Tides



- Tides are the changes in sea level that occur as a result of the gravitational pull of the moon and the sun on the water of the oceans.
- Tides play a considerable role in the life of many marine organisms, especially those that live in the area exposed at low tide and covered by high tide (the intertidal zone).

Why tides occur?



